
#### Chinatown/International District/Judkins Park Neighborhood Greenway



August 2016 Dawn Schellenberg and Summer Jawson The Levy to MCVE SEATTLE B B B B 6 6 6



### **Presentation overview**

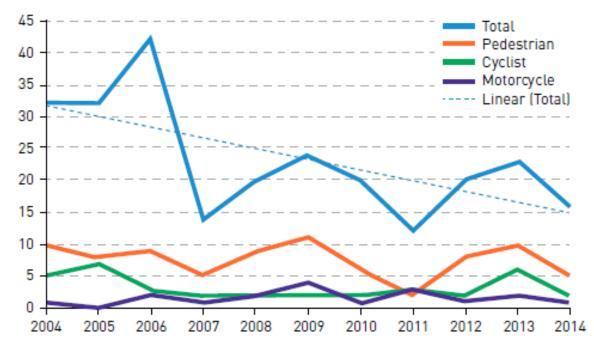


- Share information:
  - City's safety goals
  - Neighborhood greenway description

- Get feedback:
  - Recommended route
  - Safety improvements
  - Design that meets historic preservation standards

#### Focus on the vulnerable: Vision Zero

Seattle's goal: Zero traffic fatalities and serious injuries by 2030



#### TRAFFIC FATALITIES ON SEATTLE STREETS

Crashes with people walking and biking make up 8% of total, but 50% of fatalities.

### What is a Neighborhood Greenway?



- It is: A safer, calmer residential street
- It's not: Striped bike lanes, a car-free zone

# **Best locations**



Lam's Seafood Market

\_

#### Streets with:

- Low traffic speeds and volumes
- Few steep hills
- Good connections to schools, parks, libraries, and shops

# Slow speeds = safety



- Drivers are better able to stop and prevent collisions
- Calmer environment for everyone

# Traffic calming devices (diverters)



- In some cases, we can use traffic diverters to reduce traffic volumes and cut-thru traffic
- Keep emergency vehicle and bike access

# Signs and markings



- Make greenway route obvious and intuitive
- Direct people to and along the greenway
- Help people driving know people are present

# Safer crossings at busy streets

- Easier for seniors and children to cross
- Make people driving aware of people walking and biking



# Stop signs, spot fixes and public space opportunities





- Calm traffic entering and crossing the greenway
- Improve safety for people walking and biking on it

# What we've heard so far

- Enthusiasm for easier walking routes
- Desire for increased public safety
- On-street parking is important
- Consider how to encourage people biking to stop and shop
- Connect neighborhoods divided by I-5 for people walking
- Make it easier to cross Rainier Ave S
- Interest in tying into other efforts like activating area under I-5, Little Saigon Streetscape planning, Hing Hay Park expansion, public and private developments, etc.
- Bring Judkins Park and CID communities together to discuss final design

# Neighborhood Street Fund Proposal: Greenway Enhancement Project

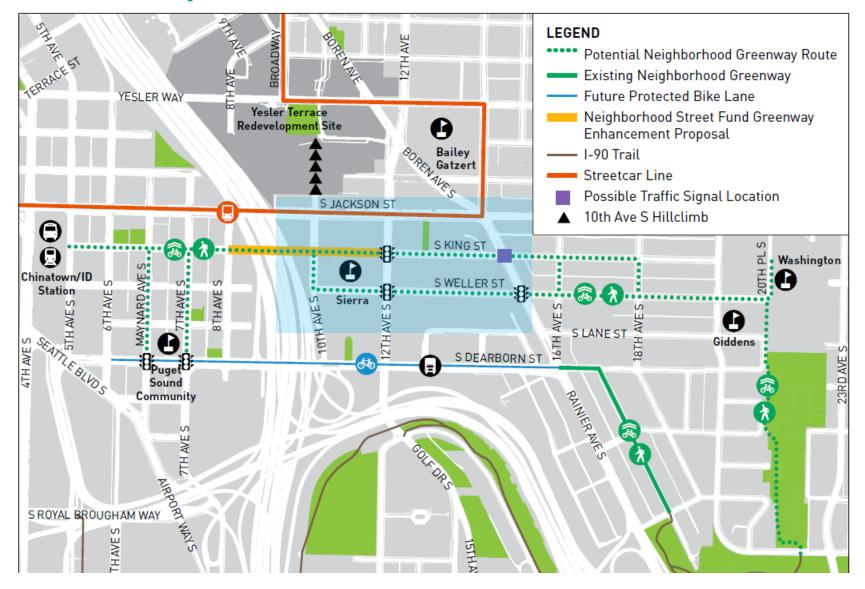
- Application submitted by Interim CDA and Living Future
- Focuses on King St between 8<sup>th</sup> and 10<sup>th</sup> Ave S
- Proposal includes: work with Little Saigon Streetscape process and community to design and construct sidewalk, planting strip area, public art and seating areas
- Projects selected by Move Seattle Oversight Committee October 2016

# Selecting routes

- Listen to community to understand what route works best
- Collect data and evaluate based on established metrics

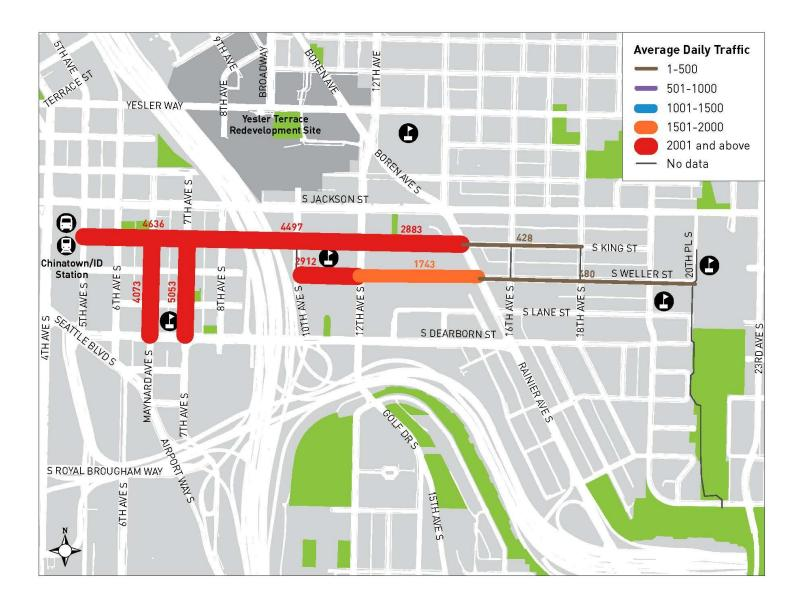
	Option 1	Option 2	Option 3
Safety			
Traffic volume		17	
Traffic speed	1	:	
Collision data (2010-1013	1. I.	.:	-
Ease of arterial crossings	I	:	
On street parking turnover / conflicts	1		
Pavement condition			
Drainage	- C	11	
Condition of existing readway		1	
Condition of sidewalk	1.	.:	
Access			
Shopping	1		
Schools	1		·
Community activities			· ·
Public transportation			
Connections to end points		·	
Helps create greenway network	1_		
Parallels higher volume/speed routes			
Not a truck, transit, emergency route			
Route Continuity		:	
Topography - Grade			
Grade of existing road	11 A	. *	
Pedestrian / bike travel			
Existing pecestrian travel		:	
Existing bike travel			· ·
Community Support		114 A	
	•	÷	
UMMARY			
•	×	×	×
•	×	×	x

# **Route options**

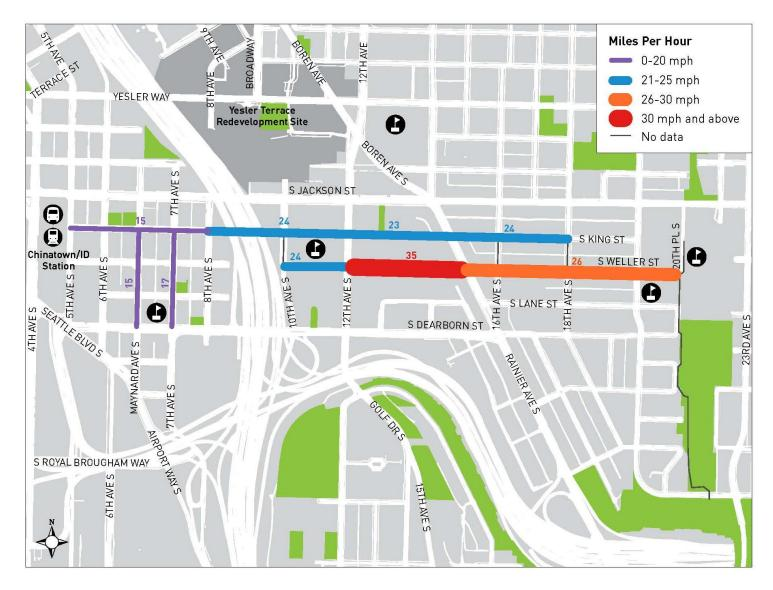


Shaded blue box represents Little Saigon Streetscape Concept Plan extents

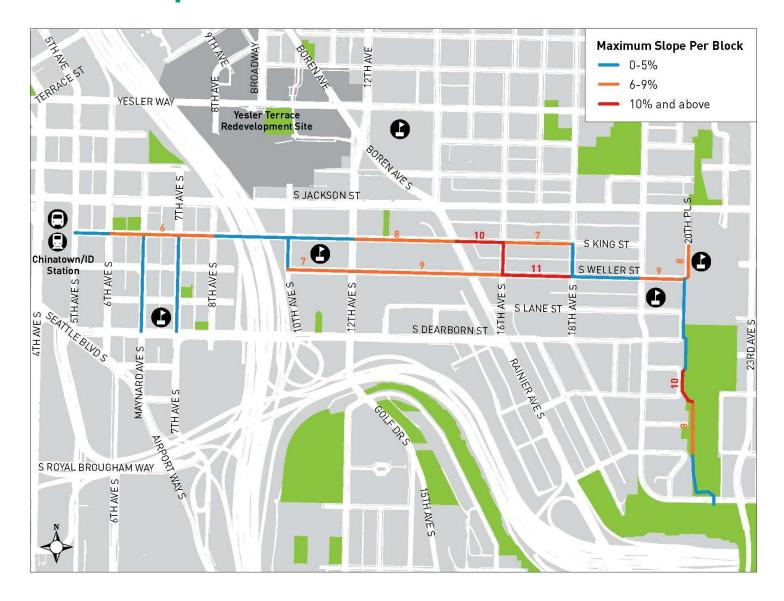
# How much traffic?



# How fast are vehicles going?



# How steep are the hills?



# Next steps

Date	Action
Summer/Fall 2016	Public input, site visits and conceptual design
Winter 2016/Spring 2017	Public input and final design
2017	Construct transportation improvements



Dawn Schellenberg (206) 684-5189

Dawn.Schellenberg@Seattle.gov

Summer Jawson (206) 684-8264 <u>Summer.Jawson@seattle.gov</u>

http://www.seattle.gov/transportation/greenways.htm



